







Warfield School Amalgamation

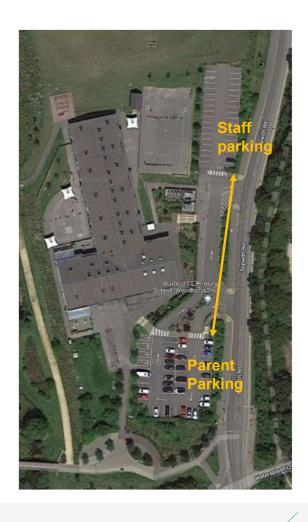
Public Consultation 31st March 2022

Car Park Management Plan

The Car Park Management Plan (CPMP), and in particular the operation of the school car park and drop off arrangements, were reinstated by the School in the Autumn 2021 term.

This appears to have improved the drop off and pick up arrangements.

There is no change proposed to this CPMP associated with the proposed migration.









Park & Stride Sites

Recommendation in approved Warfield Migration Travel Plan (September 2021).

Larks Hill

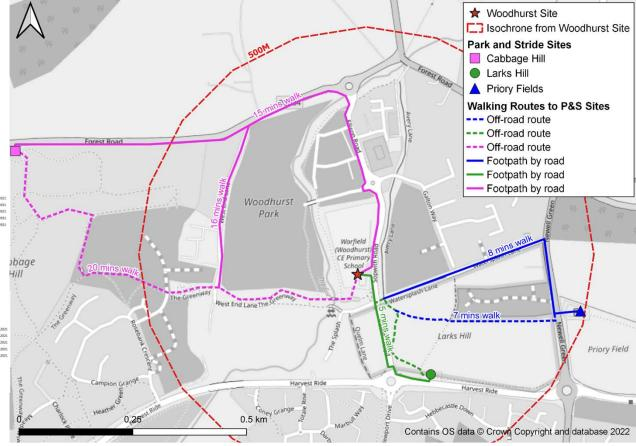
- > C.250m distance
- > 15 spaces
- > 41% residual (PM)

Priory Fields

- > C.425m distance
- > 67 spaces
- > 83% residual (AM)

...Plus Cabbage Hill











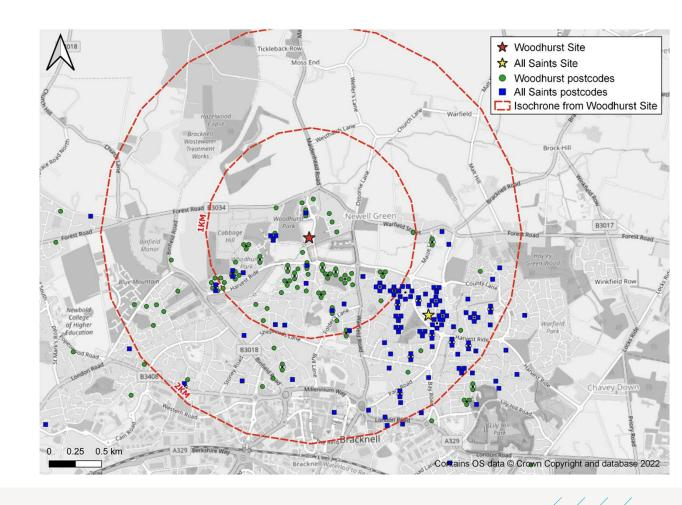
Post Code Analysis

Postcodes of enrolled pupils at Woodhurst and All Saints Site based on April 2021 survey data.

Aligned with CIHT Guidance on Providing for Journeys on Foot, including trips to education establishments.

Proximity to Woodhurst Site:

- > 15% of Households within 500m (Ideal)
- 37% of Households within 1km (Acceptable)
- > 84% of Households within 2km (Maximum).



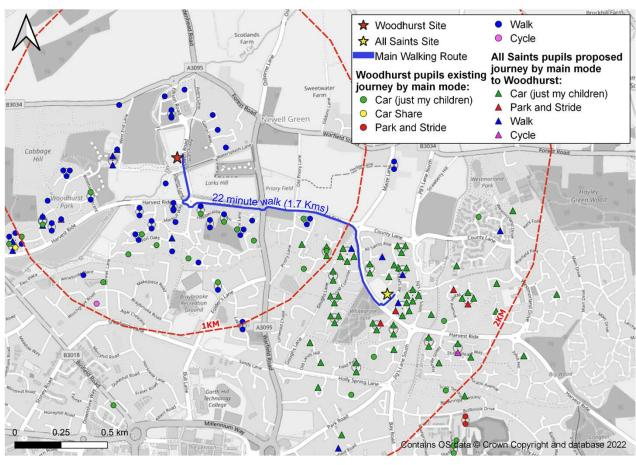






Travel by Mode





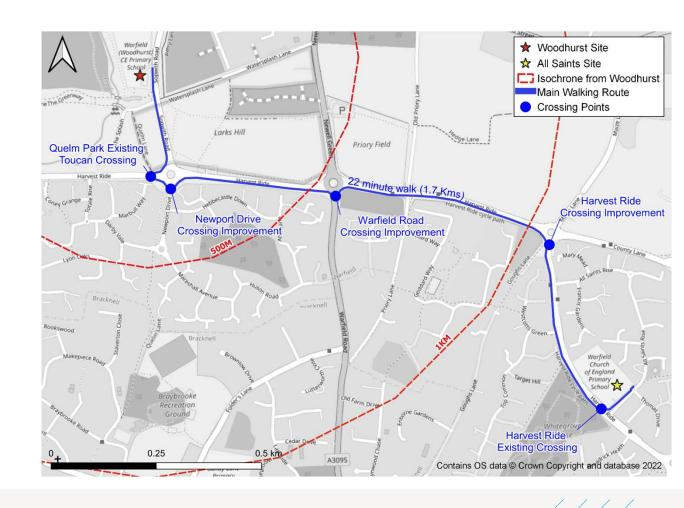






Active Travel Routes

Bracknell Forest Council (BFC)
Highways identified three locations
where they considered improvements
were needed and have now approved
Concept level design.













Active Travel

Improvement

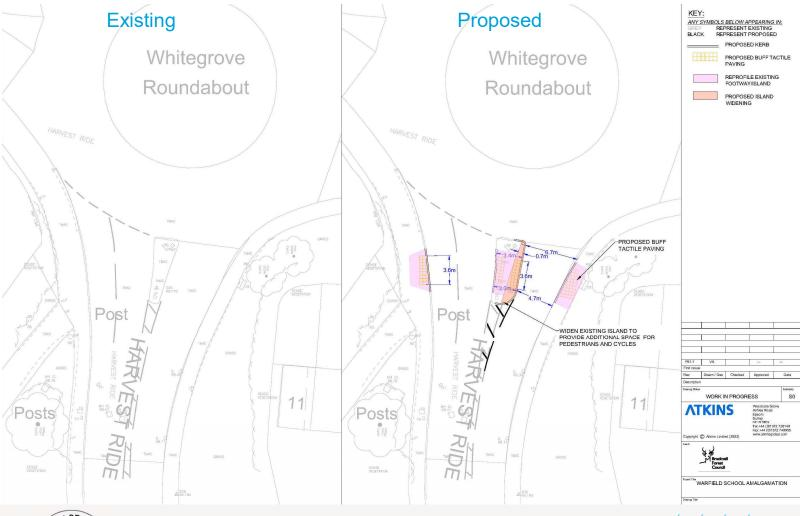
Newport Drive







Harvest Ride









Active Travel Improvement

Warfield Road







